



Shadow Study Analysis

2451-2495 Danforth Avenue

City of Toronto

Prepared For

FCHT Holdings (Ontario) Corporation

November 2024

Summary of Shadow Impacts

This Shadow Study was prepared by Bousfields Inc. in support of the subject Official Plan and Zoning Bylaw Amendment application to assess the incremental shadow impacts from the proposed development at the spring and fall equinoxes (March 21st and September 21st), and the summer and winter solstices (June 21st and December 21st) in accordance with the City of Toronto Terms of Reference for Sun/Shadow Studies.

Official Plan Policy 3.1.3(5) requires that new development be located and massed to ensure access to direct sunlight and daylight on the public realm. Policy 3.1.4(10) further provides that the tower portion of a tall building should be designed to limit shadow impacts on the public realm and surrounding properties and maximize access to sunlight and open views of the sky from the public realm. Policy 3.2.3(3) provides that the effects of development from adjacent properties on parks and open spaces, including additional shadows, will be "minimized as necessary to preserve their utility". The policies specific to the *Mixed Use Areas* designation direct that new buildings will be located and massed to "adequately limit" shadow impacts on adjacent *Neighbourhoods*, particularly during the spring and fall equinoxes (Policy 4.5.2(d)).

The closest *Neighbourhoods*-designated lands are located directly south of the subject south (i.e. the lands fronting the north side of Stephenson Avenue and the east side of Westlake Avenue). *Neighbourhoods* are also located west of the subject site across Westlake Avenue and approximately 60 metres to the north, fronting the south side of Harris Avenue.

The closest Parks-designated lands are located south

of the subject site, on the south side of Stephenson Avenue (i.e. Stephenson Park). *Parks* are also located approximately 98 metres northeast of the subject site on the east side of Chisholm Avenue (i.e. Stanley G. Grizzle Park). Other *Parks*-designated lands located in the surrounding area are Coleman Park, Maryland Park, and Dentonia Park.

The Shadow Study demonstrates that, at the spring and fall equinoxes, there will be minor incremental shadow impacts from the proposal on the portions of the surrounding *Neighbourhoods-* and/or *Parks-*designated lands during the times outlined below.

March 21st

On March 21st, from 9:18am to shortly after 12:18pm, there are incremental shadow impacts from the proposal on portions of the *Neighbourhoods*-designated lands on Gates Avenue and Harris Avenue. At 1:18pm, there is minor incremental shadow impact on the southwest corner of Stanley G. Grizzle Park. The incremental impact from the proposal is off the park by 2:18 pm. Due to the short duration of shadow and limited area of impact, it is our opinion that the utility of this open space will not be unduly impacted.

June 21st

On June 21st, the proposal has limited incremental shadow impact on the *Neighbourhoods*-designated lands south of the subject site at 6:18pm. The proposal does not cast incremental shadow on surrounding *Parks* on this date.

September 21st

On September 21st, the proposal has incremental shadow impacts from 9:18am to shortly after 12:18pm on the *Neighbourhoods*-designated lands on Gates Avenue and Harris Avenue. The proposal will also cast shadows on the *Neighbourhoods*-designated lands located south of the subject site at 6:18pm.

December 21st

On December 21st, there is incremental shadow impact from the proposal on *Neighbourhoods*-designated lands throughout the day. These shadows reach as far north as Epsom Avenue west of Westlake Avenue in the early morning hours. By mid-afternoon, incremental shadow from the proposal reaches Balfour Avenue, and before sunset to east of Victoria Park Avenue. With respect to *Parks*, the proposal has impacts on Coleman Park to the northeast from 3:18pm to 4:18pm, and at 4:18pm the Proposal has impacts on Dentonia Park, further to the northeast.

Based on the foregoing analysis, it is our opinion that the resulting incremental shadow impacts from the proposed development on lands designated *Neighbourhoods* and/ or *Parks* are "adequately limited" in accordance with the applicable Official Plan policies and that the incremental shadow impacts from the proposed development are minor and acceptable.

Open Space Key Map









9:18am

Existing Condition



Proposed Condition

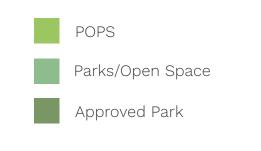




Legend







2



10:18am

Existing Condition



Proposed Condition

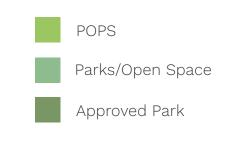




Legend







3



11:18am

Existing Condition



Proposed Condition

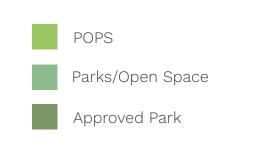




Legend









Bousfields Inc.

4

2451-2495 Danforth Avenue

12:18pm

Existing Condition



Proposed Condition



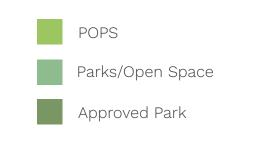


2451-2495 Danforth Avenue

Legend









usfields Inc. 5

1:18pm

Existing Condition



Proposed Condition





Legend







6



2:18pm

Existing Condition



Proposed Condition

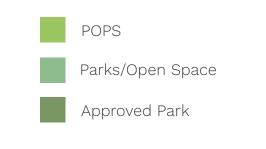


0 100 200m

Legend









Bousfields Inc.

7

2451-2495 Danforth Avenue

3:18pm

Existing Condition



Proposed Condition

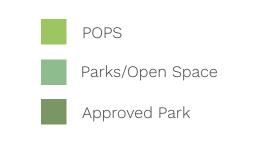




Legend







8



4:18pm

Existing Condition



Proposed Condition

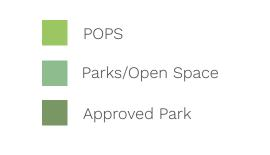




Legend









5:18pm

Existing Condition



Proposed Condition

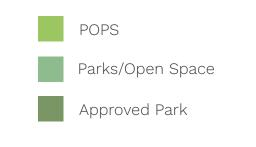




Legend









elds Inc.

2451-2495 Danforth Avenue

6:18pm

Existing Condition



Proposed Condition

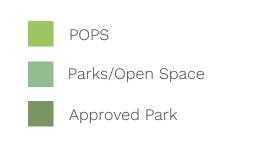




Legend











9:18am

Existing Condition



Proposed Condition





Legend

Subject Site

Development Proposal

Shadow Cast by
Development Proposal

Approved Buildings
Under Construction
Buildings

Existing Buildings

POPS
Parks/Open Space
Approved Park

Shadows Cast by Existing, Approved and Under Construction Buildings

Bousfields Inc.

13

2451-2495 Danforth Avenue

10:18am

Existing Condition



Proposed Condition



200m /

Legend

Subject Site

Development Proposal

Shadow Cast by
Development Proposal

Approved Buildings

Under Construction
Buildings

Existing Buildings

POPS

Parks/Open Space

Approved Park

Shadows Cast by Existing, Approved and Under Construction Buildings

Bousfields Inc.

14

2451-2495 Danforth Avenue

11:18am

Existing Condition



Proposed Condition

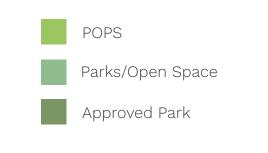


200m /

Legend









Bousfields Inc.

15

2451-2495 Danforth Avenue

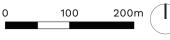
12:18pm

Existing Condition



Proposed Condition

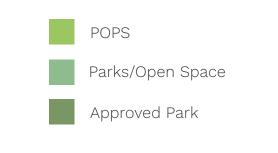




Legend









Bousfields Inc.

16

2451-2495 Danforth Avenue

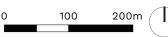
1:18pm

Existing Condition



Proposed Condition






Legend









Bousfields Inc.

2451-2495 Danforth Avenue

2:18pm

Existing Condition



Proposed Condition

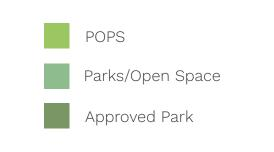


200m /











Bousfields Inc.

18
2451-2495 Danforth Avenue

3:18pm

Existing Condition



Proposed Condition

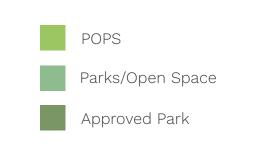




Legend









Bousfields Inc.

19
2451-2495 Danforth Avenue

4:18pm

Existing Condition



Proposed Condition

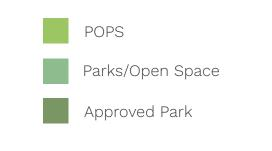




Legend



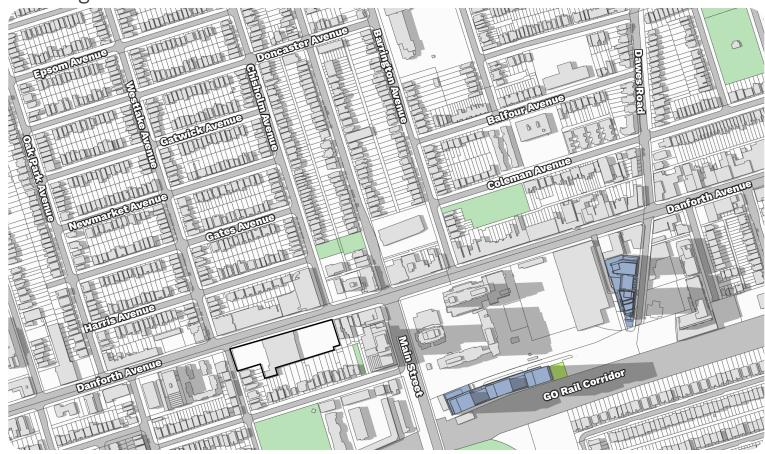






5:18pm

Existing Condition



Proposed Condition

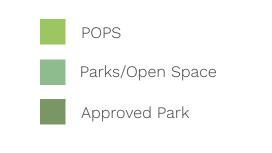




Legend









6:18pm

Existing Condition



Proposed Condition

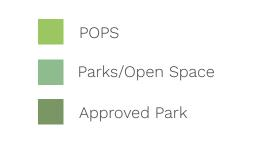




Legend











9:18am

Existing Condition



Proposed Condition

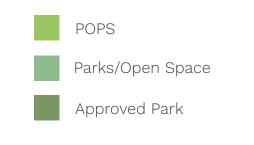




Legend









Bousfields Inc.

24

2451-2495 Danforth Avenue

10:18am

Existing Condition



Proposed Condition

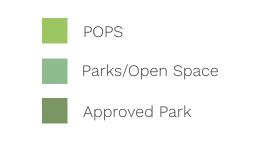




Legend









sfields Inc.

25

2451-2495 Danforth Avenue

11:18am

Existing Condition



Proposed Condition






Legend









12:18pm

Existing Condition



Proposed Condition

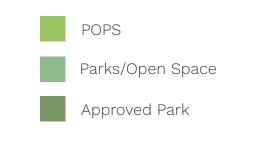




Legend









1:18pm

Existing Condition



Proposed Condition






Legend









2:18pm

Existing Condition



Proposed Condition

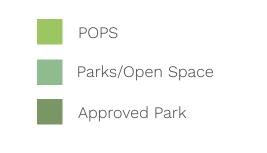




Legend









sfields Inc.

29

2451-2495 Danforth Avenue

3:18pm

Existing Condition



Proposed Condition

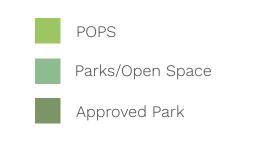


200m











Bousfields Inc.

30

2451-2495 Danforth Avenue

4:18pm

Existing Condition



Proposed Condition

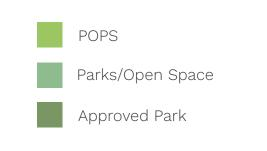




Legend









5:18pm

Existing Condition



Proposed Condition

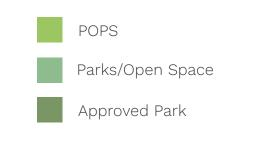




Legend









6:18pm

Existing Condition



Proposed Condition

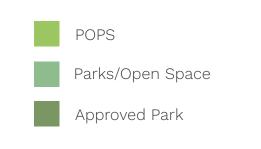




Legend











9:18am

Existing Condition



Proposed Condition





Legend

Subject SiteDevelopment ProposalShadow Cast by Development Proposal Approved Buildings

Under Construction
Buildings

Existing Buildings

POPS
Parks/Open Space
Approved Park

Shadows Cast by Existing, Approved and Under Construction Buildings


10:18am

Existing Condition



Proposed Condition

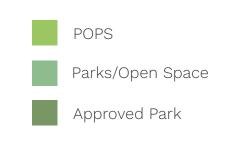




Legend









11:18am

Existing Condition



Proposed Condition





Legend

Subject Site

Development Proposal

Shadow Cast by
Development Proposal

Approved Buildings

Under Construction
Buildings

Existing Buildings

POPS
Parks/Open Space
Approved Park

37

Shadows Cast by Existing, Approved and Under Construction Buildings

Bousfields Inc.

12:18pm

Existing Condition



Proposed Condition





Legend

Subject Site

Development Proposal

Shadow Cast by
Development Proposal

Approved Buildings

Under Construction
Buildings

Existing Buildings

POPS
Parks/Open Space
Approved Park

Shadows Cast by Existing, Approved and Under Construction Buildings

1:18pm

Existing Condition



Proposed Condition





Legend

Subject Site

Development Proposal

Shadow Cast by
Development Proposal

Approved Buildings

Under Construction
Buildings

Existing Buildings

POPS
Parks/Open Space
Approved Park

Shadows Cast by Existing, Approved and Under Construction Buildings

elds Inc.

2451-2495 Danforth Avenue


2:18pm

Existing Condition



Proposed Condition





Legend

Subject Site

Development Proposal

Shadow Cast by
Development Proposal

Approved Buildings

Under Construction
Buildings

Existing Buildings

POPS

Parks/Open Space

Approved Park

Shadows Cast by Existing, Approved and Under Construction Buildings

is Inc.

3:18pm

Existing Condition



Proposed Condition





Legend







41



4:18pm

Existing Condition



Proposed Condition





Legend











